

Endless Possibilities!

### PROPERTY FOR SALE

Benton County, IA Buildings & 30 Acres M/L

Farmtastic 3, LLC

\$549,000





JOHN AIRY

Real Estate Agent, Farm Manager
Auctioneer

Licensed In Iowa

319-350-0474

iphn@growthland.com

www.growthland.com

Office: 319-377-1143



# Property Details

### Benton County, IA Buildings & 30 Acres M/L

#### **Address**

5141 & 5143 22nd Ave, Mt Auburn, IA 52313

Township: Cedar

#### Location

This facility is located 22 minutes from Waterloo/Cedar Falls metro and 26 miles from the Cedar Rapids metro area just 6 miles from the Avenue of the Saints. Located 6 miles southwest of Brandon and Interstate 380, and 3 miles northeast of Mt. Auburn. Located on hard surfaced road!

**Acreage Breakdown:** 

Taxable Acres:30.02Tillable Acres:9.00

**Soil Productivity:** Tillable CSR2: 55.8

Property Taxes: \$3,618.00

Parcel Numbers: 39015210

39015230 39027800

School District: Vinton-Shellsburg

#### **Comments:**

Hay field is currently rented. Lease can be renewed or terminated. Rent for 2025 will be prorated to date of closing. Currently used as a storage facility, however many possibilities including manufacturing, vertical farming and much more! Potential site for new dwelling construction. Opportunities are endless! Sellers may possibly consider a lease or contract sale.



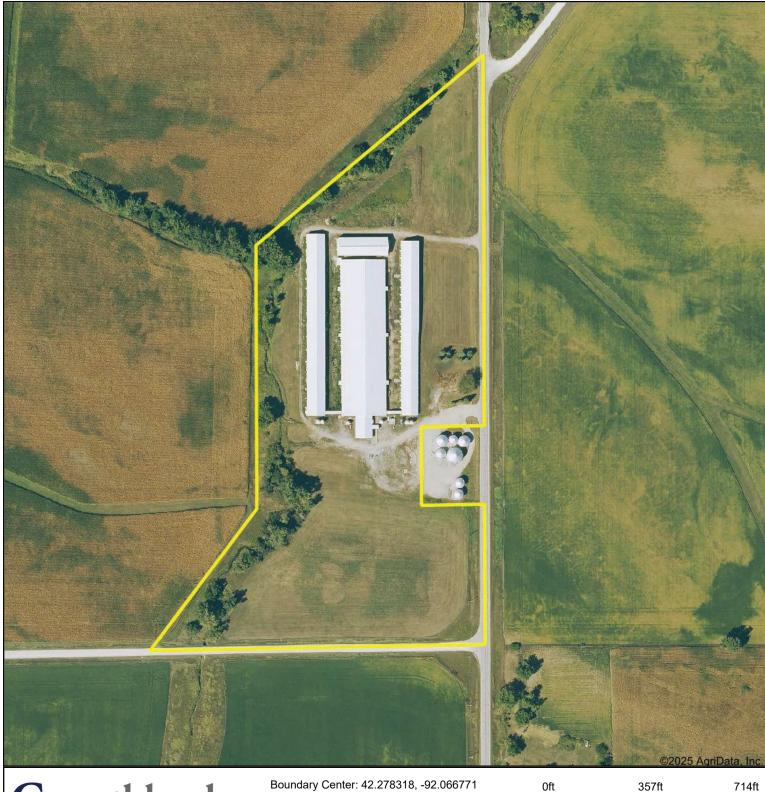
# **Property Details**

## Benton County, IA Buildings & 30 Acres M/L

Site Overview										
<b>Building Type:</b>	Steel Utility Building	Steel Utility Building	Egg Layering	Egg Layering	Egg Layering					
Year Built:	1983	1983	1984	1999	2008					
Size:	50'x 160'	14' x 16'	55' x 582'	49' x 568'	140' x 500'					
Ceiling Height:	24'				10'					
Current Use:	Clean and empty	Electrical Building	Empty/Not yet refurbished	Empty/Not yet refurbished	Cleaned and open for storage. divided room					
Electrical:	Large electrical power supply (3-phase power)									
Septic:	No Septic on site									
Potential Uses:	Manufacturing, Vertical farming, storage, or agricultural operations									
Easements:	Existing Easement for Driveway to adjoining bin site									
Comments:	Concrete floors throughout, 2 loading docks on south end of 2008 building and 2-35,000 sq feet concrete bays of open area.									

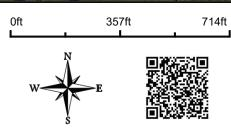


### **Aerial Map**



Growthland

12-86N-11W **Benton County** Iowa



1/26/2025

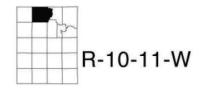


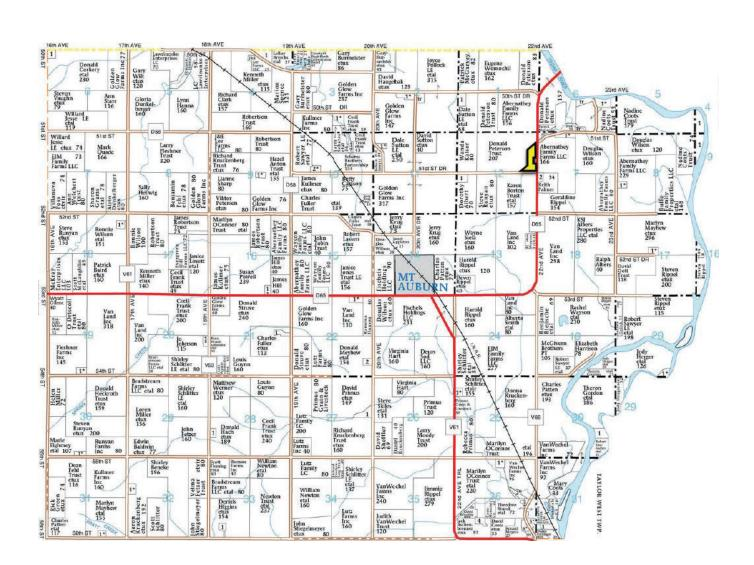


## Benton County, IA Buildings & 30 Acres M/L

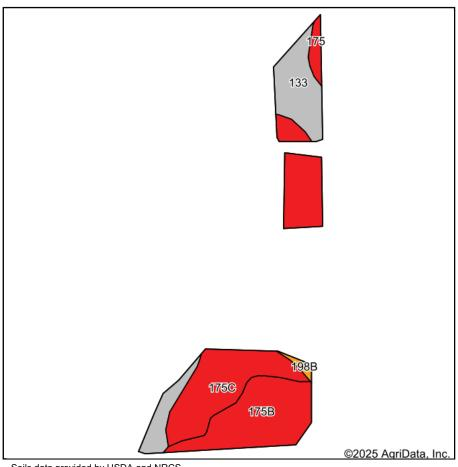
T-86-N

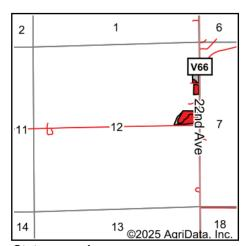
CEDAR PLAT





### **Soils Map**





State: lowa
County: Benton
Location: 12-86N-11W

Township: Cedar

Acres: 9

Date: 1/26/2025







Soils data provided by USDA and NRCS.

one data provided by occitant into-									
Area Symbol: IA011, Soil Area Version: 27									
Code	Soil Description	Acres	Percent of field	CSR2 Legend	CSR2**				
175B	Dickinson fine sandy loam, 2 to 5 percent slopes	4.07	45.3%		50				
175C	Dickinson fine sandy loam, 5 to 9 percent slopes	2.46	27.3%		45				
133	Colo silty clay loam, 0 to 2 percent slopes, occasionally flooded	2.10	23.3%		78				
175	Dickinson fine sandy loam, 0 to 2 percent slopes	0.26	2.9%		55				
198B	Floyd loam, 1 to 4 percent slopes	0.11	1.2%		89				
Weighted Average									

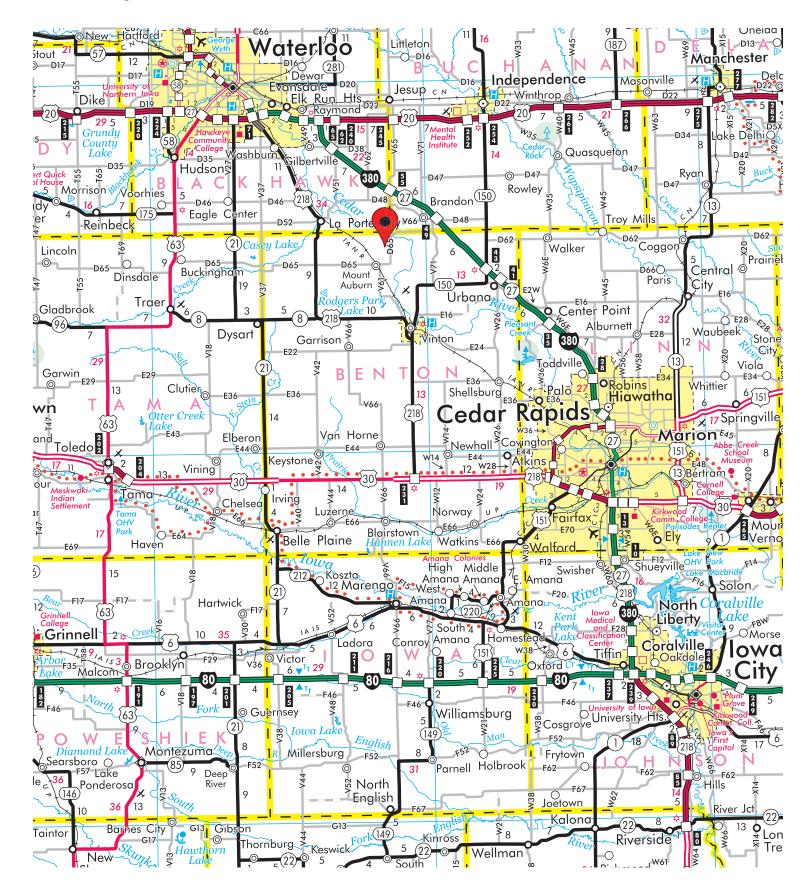
<sup>\*\*</sup>IA has updated the CSR values for each county to CSR2.

### **Iowa Transportation Map**



www.iowadot.gov







### **Property Photos**

## Benton County, IA Buildings & 30 Acres M/L



View from the southwest looking northeast



View from the northeast looking southwest




### **Property Photos**

# Benton County, IA Buildings & 30 Acres M/L



Interior



Interior



Exterior view looking north



Interior



Interior



50 x 88 Shed